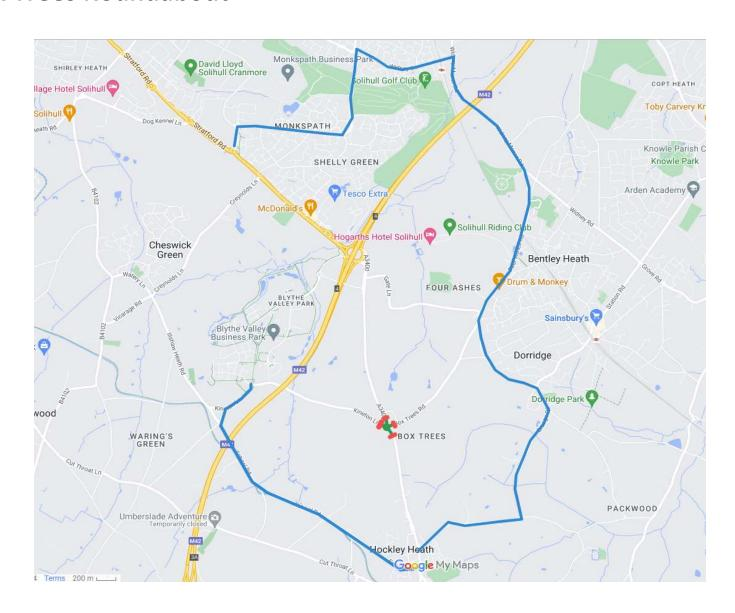
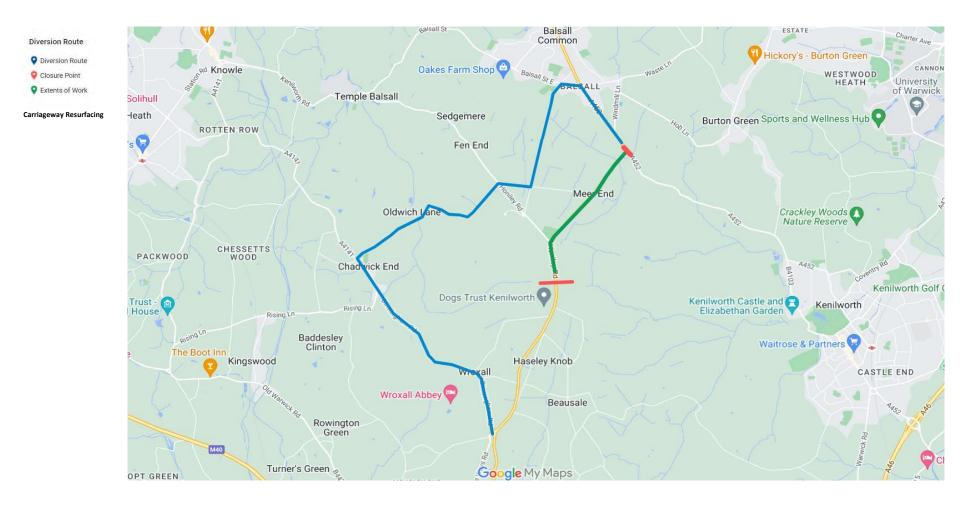
### **A3400 Box Trees Roundabout**

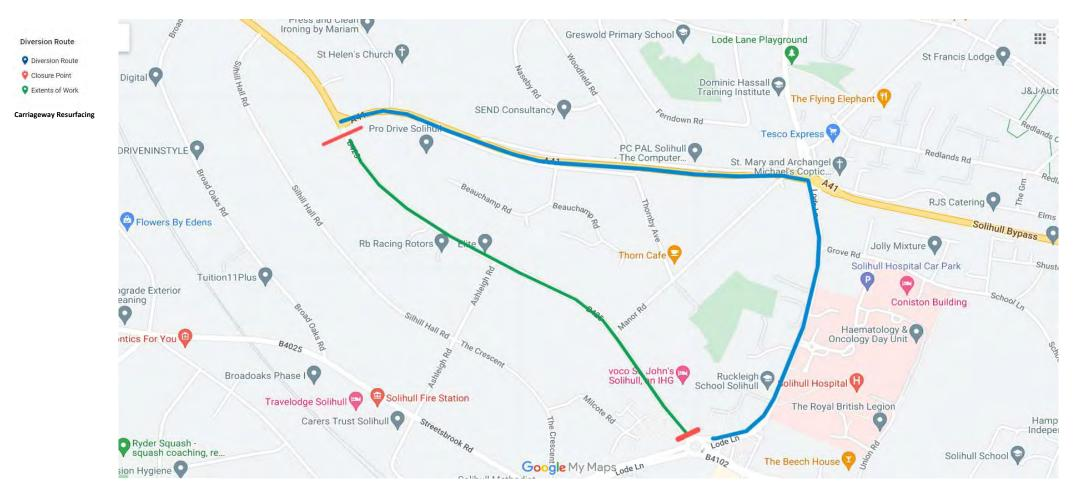




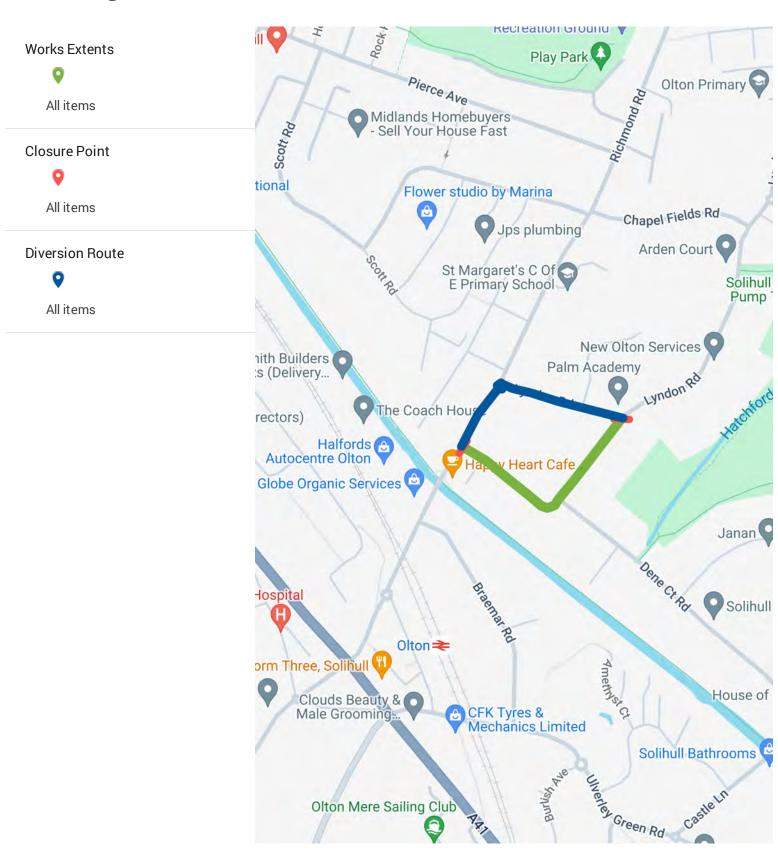
### **A4177 Meer End Road**



### **B425 Warwick Road**

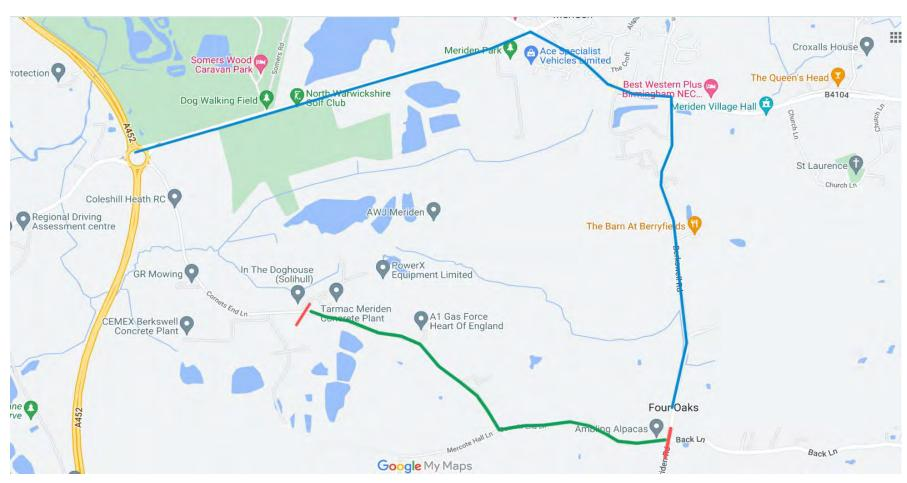


# **Barrington Road**

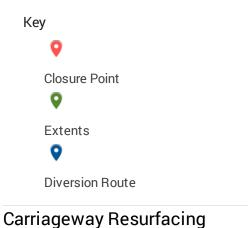


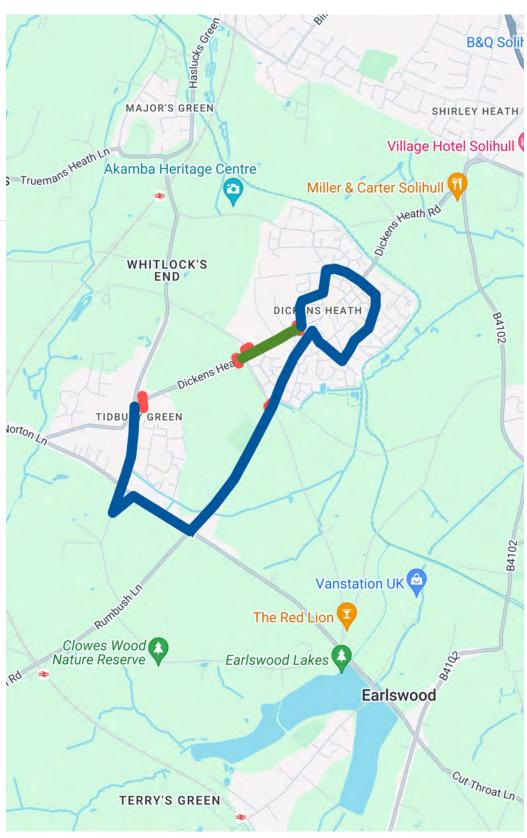
### **Cornets End Lane**





## **Dickens Heath Diversion**





### **Hazeloak Road**

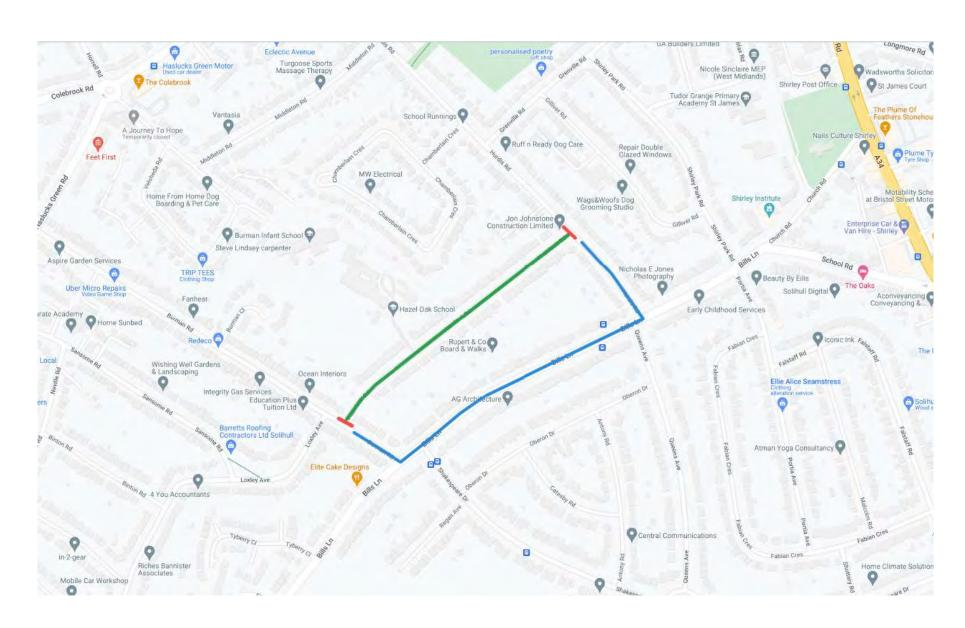
Diversion Route

O Diversion Route

Closure Point

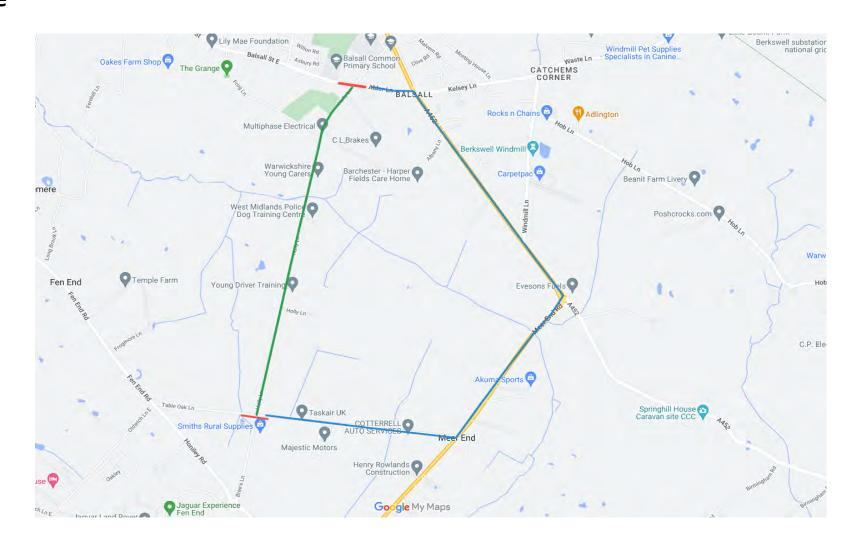
Extents of Work

**Carriageway Resurfacing** 

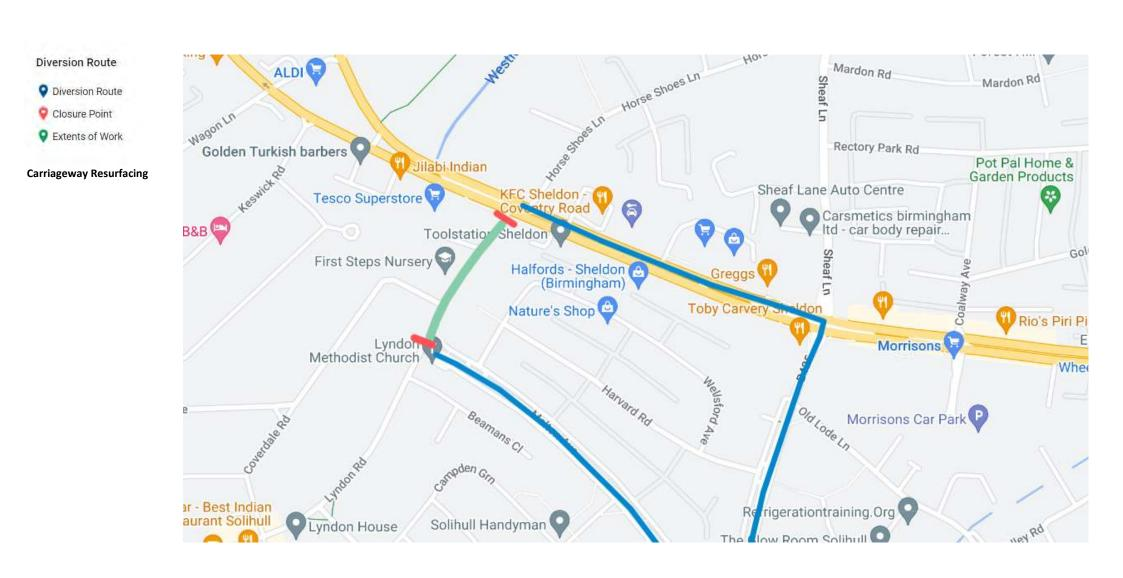


### **Holly Lane**



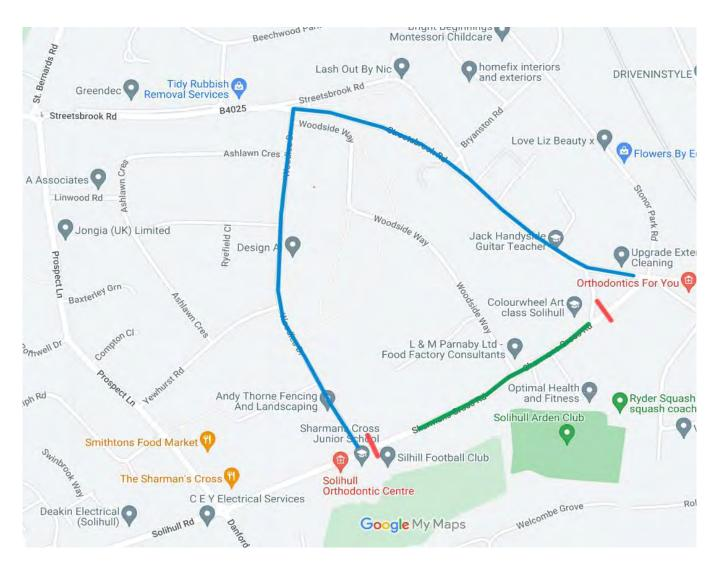


## **Lyndon Road - Boundary - Melton Avenue**

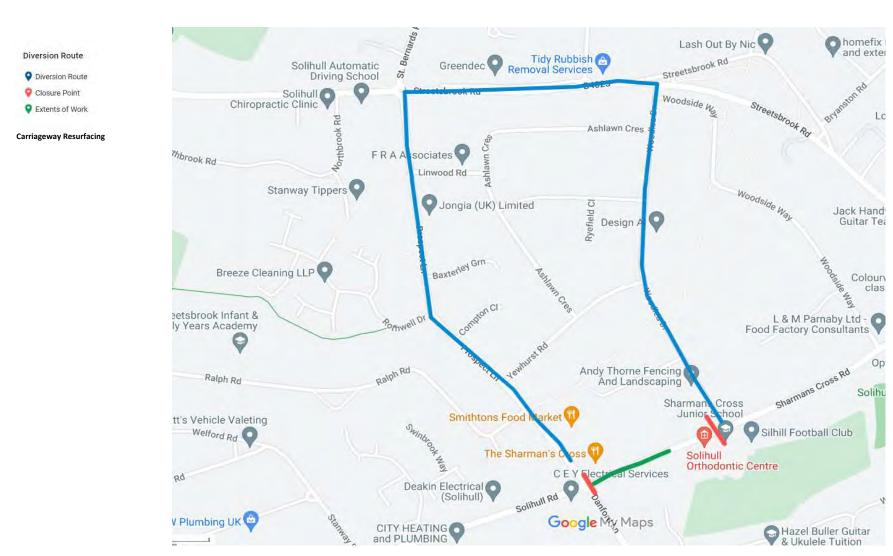


### **Sharmans Cross Road - Streetsbrook Rd to No.58**

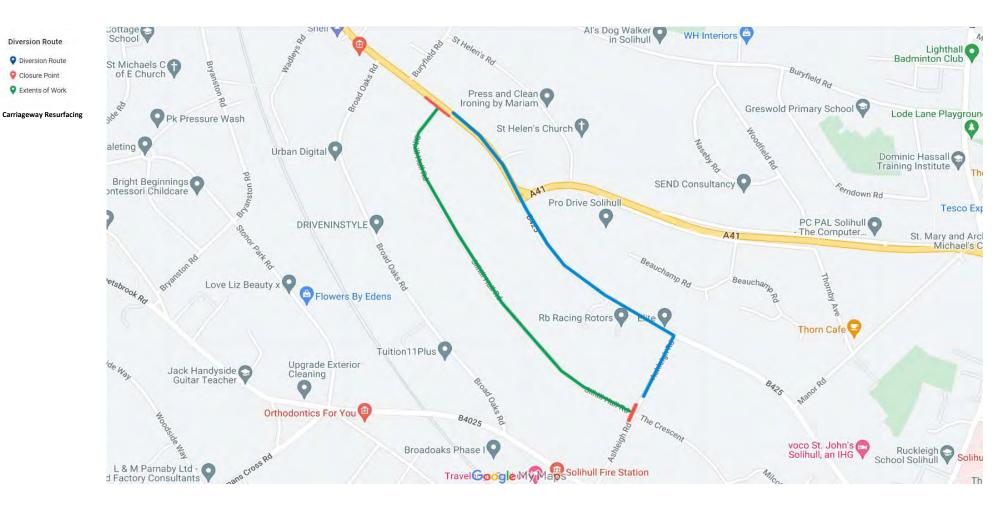




### **Sharmans Cross Road - Danford Lane Rbt to No.114**

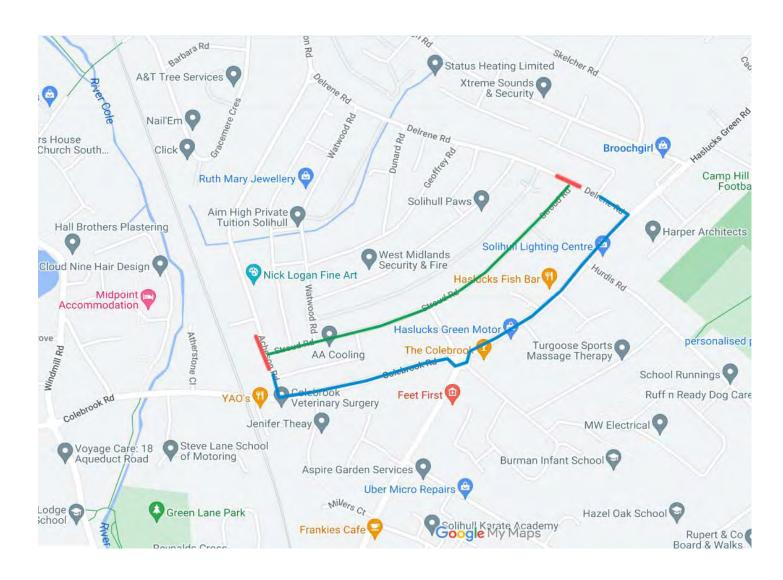


#### **Silhill Hall Road**



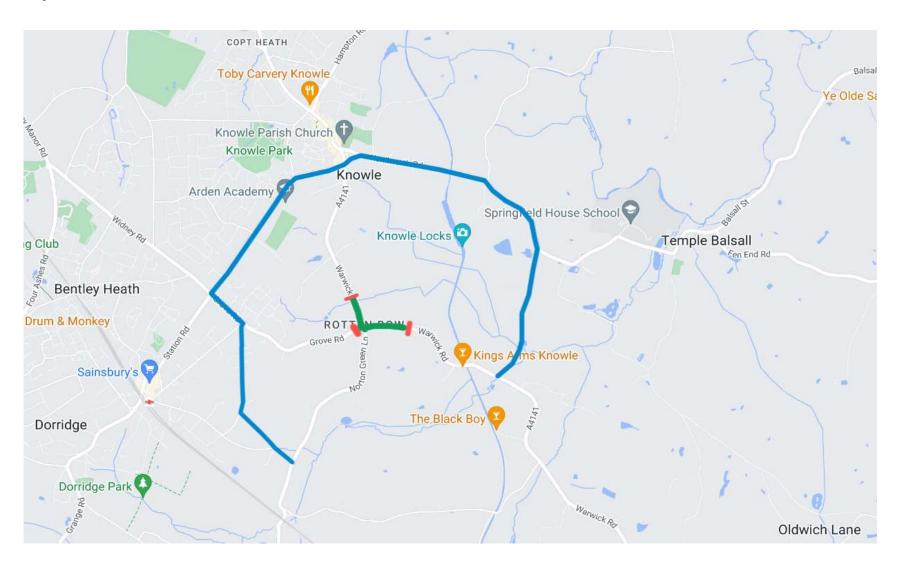
### **Stroud Road**





## Warwick Road, Rotten Row





### **Wherretts Well Lane**



